PPRVP Disaster Plan Fact Sheet



Pasco County Evacuation Routes

Always try to use evacuation routes which have been pre-selected by local authorities. Using shortcuts may cause evacuation delays due to impassable, dangerous, or closed roads. Below are the Pasco County shelters and your designated evacuation routes.

***** NOTE *****

Mobile Home and RV Residents must evacuate regardless of current evacuation level

Pasco County Shelters

Click on school name for directions

*** All shelters may not be open, check your local news channel to see what shelters are open or call numbers listed ***

SHELTER 1 & 2			
Pine View Elementary	5333 Parkway Blvd.	Land O' Lakes, 34639	813-794-4800
Pine View Middle	5334 Parkway Boulevard	Land O' Lakes, 34639	813-794-4800
Drive out of Paradise Pines RV Park Turn RIGHT on Leonard Road Turn LEFT on US-41 (also known as Land O Lakes Blvd) Turn RIGHT on Hale Road (it becomes Canterbury Drive) Turn LEFT onto Shimming Star Drive Turn LEFT onto Parkway Blvd End at 5334 Parkway Blvd CULL TETE 2			
SHELTER 3 Denham Oaks Elementary	1422 Oak Grove Blvd	Lutz, 33559	813-794-1600
Drive out of Paradise Pines RV Park Turn RIGHT on Leonard Road Turn LEFT on US-41 (also known as Land O Lakes Bivd) Turn RIGHT on Hwy 54 (keep going pass Collier Parkway and pass Livingston Rd) Turn RIGHT onto Oak Grove Blvd End at 1422 Oak Grove Blvd			

Local Weather URLs National Hurricane Center

http://www.nhc.noaa.gov/

Local Lutz, FL weather http://www.wunderground.com/cgi-bin/findweather/getForecast?query=33558

NOAA's (National Weather Service) http://www.nws.noaa.gov/

Page 1 of 4 8/3/2009

Pasco County Emergency Management

James D. Martin 7530 Little Road New Port Richey, FL 34654 Phone: 727-847-8137 Fax: 727-847-8004 http://www.pascoemergencymanagement.com

Florida Division of Emergency Management

2555 Shumard Oak Boulevard Tallahassee, Florida 32399-2100

http://www.FloridaDisaster.org

When a disaster threatens or strikes, the Pasco County Red Cross provides shelter, food, and health/mental health services to address basic human needs. They also feed emergency workers, handle inquiries from concerned PPRVP members outside the disaster area and help those affected by disaster to access other available resources. The Red Cross can also provide you with emergency shelter information.



Tampa Bay Chapter 3310 West Main Street Tampa, FL 33607 Phone: 813-348-4820 Fax: 813-348-4830 http://www.redcrosstbc.org

Familiarize yourself with the terms that are used to identify a hurricane.

- A **hurricane watch** means a hurricane is possible in your area. Be prepared to evacuate. Monitor local radio and television news outlets or listen to NOAA Weather Radio for the latest developments.
- A **hurricane warning** is when a hurricane is expected in your area. If local authorities advise you to evacuate, leave immediately.
- Hurricanes are classified into **five categories** based on their wind speed, central pressure, and damage potential. Category Three and higher hurricanes are considered major hurricanes, though Categories One and Two are still extremely dangerous and warrant your full attention.

Saffir-Simpson Hurricane Scale				
Scale Number (Category)	Sustained Winds (MPH)	Damage	Storm Surge	
1	74-95	Minimal: Unanchored mobile homes, vegetation and signs.	4-5 feet	
2	96-110	Moderate: All mobile homes, roofs, small crafts, flooding.	6-8 feet	
3	111-130	Extensive: Small buildings, low-lying roads cut off.	9-12 feet	
4	131-155	Extreme: Roofs destroyed, trees down, roads cut off, mobile homes destroyed. Beach homes flooded.	13-18 feet	
5	More than 155	Catastrophic: Most buildings destroyed. Vegetation destroyed. Major roads cut off. Homes flooded.	Greater than 18 feet	

For more information on being informed visit:

http://www.ready.gov/america/beinformed/hurricanes.html

The National Weather Service (NWS)

www.weather.gov

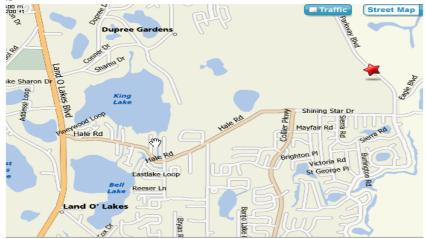
Federal Emergency Management Agency (FEMA) www.ready.gov

The Weather Channel

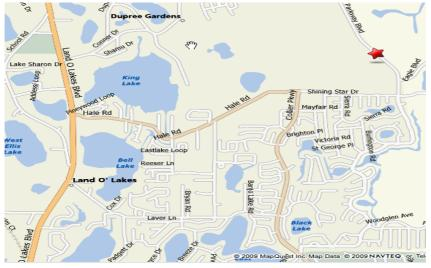
www.weather.com

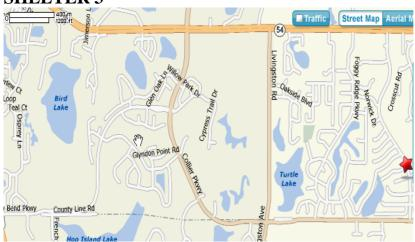
Page 3 of 4 8/3/2009

SHELTER 1



SHELTER 2





SHELTER 3

Page 4 of 4 8/3/2009